

# The eENVplus vision

Carmelo Attardo GISIG

#### National workshop Athens, October 1st, 2014

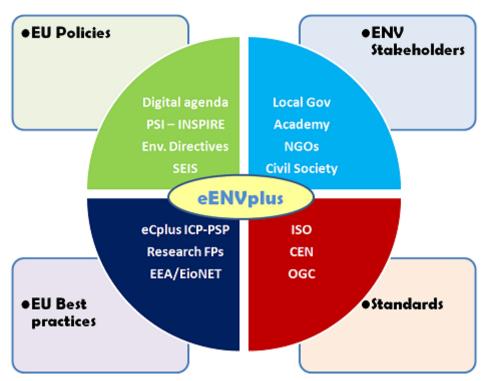






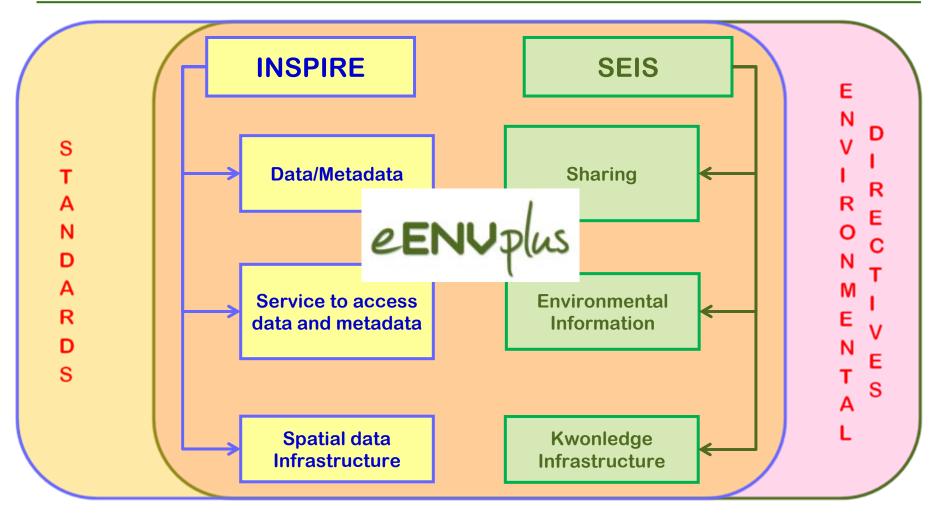
## Key objective

- to support INSPIRE and SEIS implementation
- through deployment and integration of value-added eEnvironment services
- available at national level and through past/on-going key EC-funded project.





#### Contribution to the EU policy





Metadata / data harmonisation (1/2)

METADATA

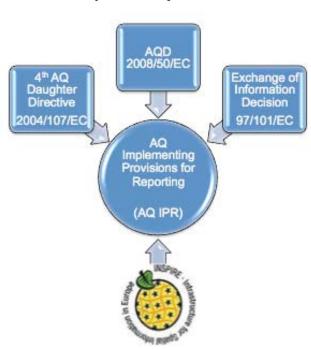
- IR for metadata from 2008
- Good awareness between stakeholders
- Consolidated solutions (INSPIRE geoportal tools)
  DATA
- the complexity for understanding the models
- the physical building of the harmonised data through tools often complex and with not sufficient support
- ■the validation processes of the produced data which until now cannot be objectively and uniquely defined.



### **Operational requirements**

### Metadata / data harmonisation

implementing the environmental monitoring and reporting processes by the integration and adaptation of the existing EU directives (INSPIRE, ISA, eGov) and their implementing rules and guidelines, driving the process by the requirements and the constraints coming from the operational application of the directives in regional, national and European context.



(2/2)



### Services requirements

### (1/2)

- Five main classes of services has been identified
  - □ Ingestion, harmonisation and validation services
  - □ Data access services
  - □ Processing services
  - □ Metadata services
  - □ Advanced services
- The data access services represent the entry point for data processing → an easy-to-use solution for setting data access services according to the reference standards



### Services requirements

(2/2)

- The processing services should be based as much as possible on standard interfaces that means to use the data access services as input/output interface protocols.
- the processing services are required to be open to standard data model (INSPIRE data themes) but also to consume service exposing not INSPIRE compliant data



### Semantic interoperability

- the need to have at disposal a shared understanding on terms and meanings related to the different environmental themes. This is driven:
  - □ at top level by the INSPIRE directive but, overall,
  - □ by the harmonisation processes requested in operational analysis of heterogeneous datasets and services.
- shared terminologies and services to drive
   the harmonisation of the data content
  - □ the provision of semantic services exploiting the harmonised content of the exposed data.



### Strategic requirements (1/2)

- the feasibility to replicate the developed services in different thematic contexts as well as location contexts
  - to drive the design of the processing services to be independent by the data format and extent,
  - to separate the data ingestion by the data processing but respecting the IPR on data.
- The re-use needs → open software development trend minimizing the use of licensed tools and components to guarantee the re-usability of the produced tools with low cost and low licences constraints.
- scalable design → to modulate and to distribute the infrastructure components in distributed computational resources



### Strategic requirements (2/2)

- Making the eENVplus services operational means to make operational also the involved stakeholders which have to manage and exploit the designed technological solutions
- ➡ to support the stakeholders for building the capacity in organizing, managing and exploiting these new technologies through a set of actions focused on:

□Increasing the awareness

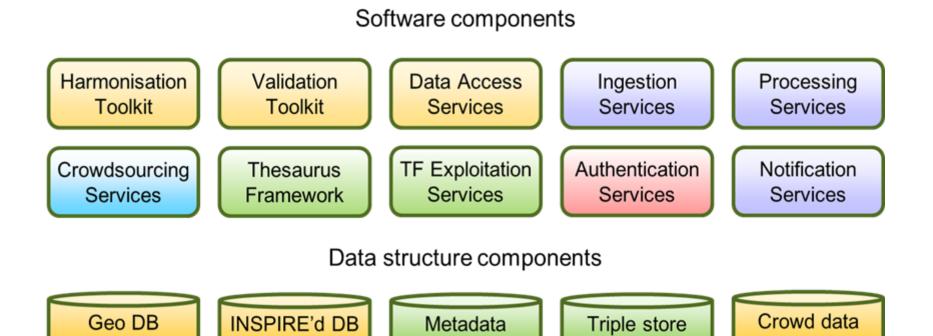
□Sharing the knowledge

□Stimulating the cooperation and collaborations

■ → the exploitation of the Training framework

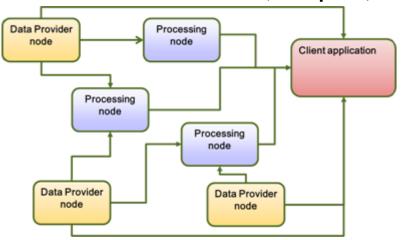


eENVplus infrastructure is composed by a set of components combined into the nodes of the infrastructure



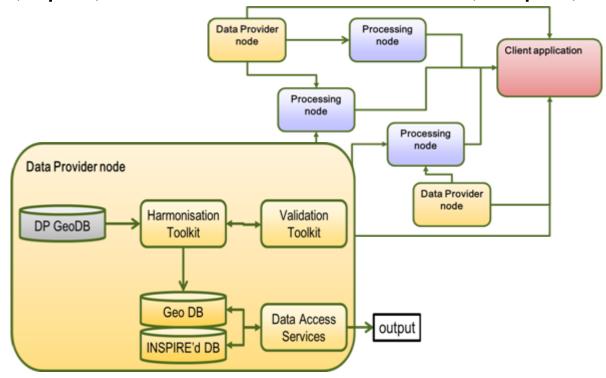


The eENVplus infrastructure is composed by different nodes which are linked between them through input/output interface protocols realised by the ingestion services (input) and data access service (output).



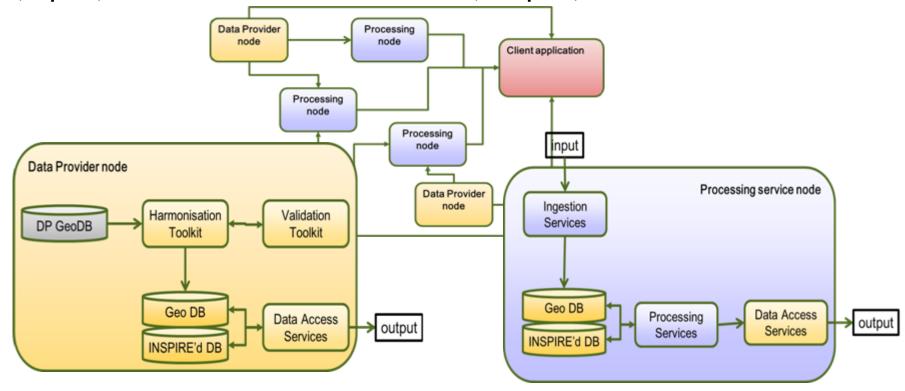


The eENVplus infrastructure is composed by different nodes which are linked between them through input/output interface protocols realised by the ingestion services (input) and data access service (output).



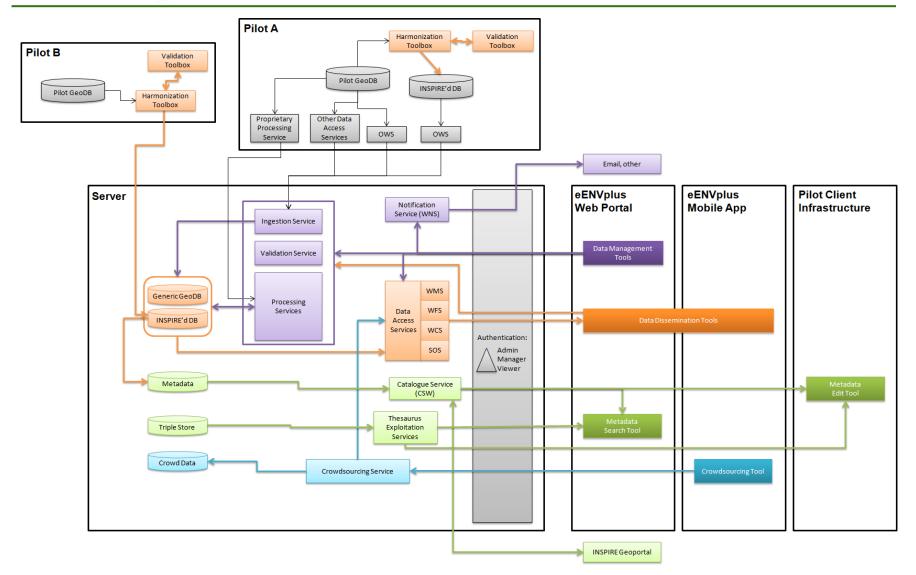


The eENVplus infrastructure is composed by different nodes which are linked between them through input/output interface protocols realised by the ingestion services (input) and data access service (output).



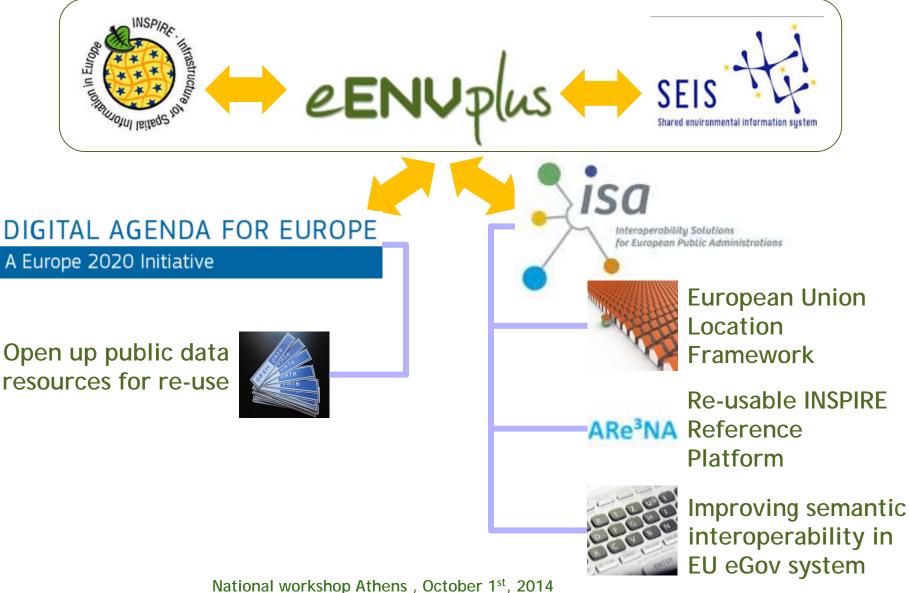


#### eENVplus central node





#### Contribution to the EU policy





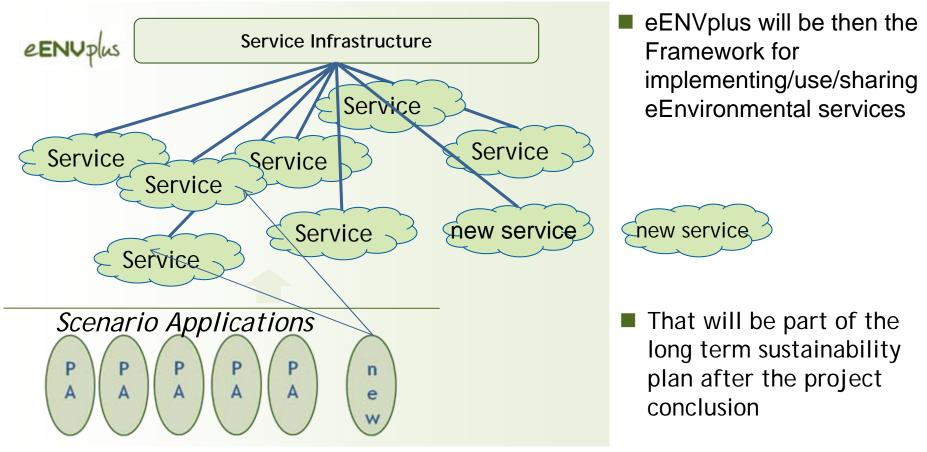
### Main eENVplus goals

- The provision of an interoperable solution to share and process geo-spatial data in order to provide added value information and services to be shared in a crosslanguage, cross-scale and cross-thematic environment
- The provision of re-usable solutions, in term of open data, open services, open components, open infrastructures, open applications
- The contribution to the European policies and international standards in the frame of the European eGovernment actions, with a special attention to the EU Directives like INSPIRE, PSI, the Environmental Directives (Air, Water, Habitas, Flood, Waste, etc.) based on the best practices coming from the application in real and heterogeneous contexts of the eENVplus infrastructure.



### In Perspective

• eENVplus Infrastructure is the base for including new applications and new services also within future projects at a European and National level





#### Thank You!

Carmelo Attardo *c.attardo@gisig.it* GISIG

National workshop Athens , October 1st, 2014